NEW ALBANY COUNTRY CLUB SECTION 21 **RICHMOND SQUARE**

(INCLUDING A RESUBDIVISION OF PART OF LOTS 6 AND 7 AND ALL OF LOTS 8, 9, 10 AND 11 OF RUSSELL LEE MANOR (P.B. 24, P. 41))

Situated in the State of Ohio, County of Franklin, Village of New Albany, and in Quarter Township 3, Township 2, Range 16, United States Military Lands, containing 5.510 acres of land, more or less, said 5.510 acres being comprised of 1) part of Lots 6, 7 10 and 11 and all of Lots 8 and 9 as the same are numbered and delineated on the subdivision plat entitled "Russell Lee Manor" and shown of record in Plat Book 24, Page 41, all of Russell Lee Drive as vacated by Ordinance Number 26-2004, as conveyed to **RICHMOND SQUARE, LLC** by deed of record in Instrument Number 200508120164256, 2) a part of Lots 10 and 11, also being part of those tracts of land conveyed to THE NEW ALBANY COMPANY LLC by deeds of record in Official Record 12772/05, Instrument Number 200304030097387 and Instrument Number 200206060141439, 3) all of that tract of land conveyed to the NEW ALBANY COMPANY BY DEED OF RECORD IN Official Record 13030C10, all being of record in the Recorder's Office, Franklin County, Ohio.

The undersigned, **THE NEW ALBANY COMPANY LLC**, a Delaware limited liability company, successor to THE NEW ALBANY COMPANY LIMITED PARTNERSHIP, a Delaware limited partnership, successor to THE NEW ALBANY COMPANY, an Ohio general partnership (see deed of record in Official Record 21256E01 and Affidavit in Aid of Title of record in Instrument Number 199811120289607, both being of record in the Recorder's Office, Franklin County, Ohio), by BRENT B. BRADBURY, Chief Financial Officer, and RICHMOND SQUARE LLC, an Ohio limited liability company, by DUFFY HOMES INC., an Ohio corporation, Managing Partner, by VINCE KOLLAR, President, owners of the lands platted herein, duly authorized in the premises, do hereby certify that this plat correctly represents their "NEW ALBANY COUNTRY CLUB SECTION 21 **RICHMOND SOUARE**", a new subdivision containing Lots numbered 1 to 12, both inclusive, do hereby accept this plat of same, and dedicates to public use, as such, all of McDonald Lane and Richmond Square shown hereon and not heretofore dedicated.

Easements are hereby reserved in, over and under areas designated on this plat as "Easement" or "Drainage Easement". Each of the aforementioned designated easements permit the construction, operation and maintenance of all public and quasi-public utilities above, beneath and on the surface of the ground and, where necessary, for the construction, operation and maintenance of service connections to all adjacent lots and lands and for storm water drainage. Within those areas designated "Drainage Easement" on this plat, an additional easement is hereby reserved for the purpose of constructing, operating and maintaining major storm water drainage swales and/or other storm water drainage facilities. No above grade structures, dams or other obstructions to the flow of storm water runoff are permitted within Drainage Easement areas as delineated on this plat unless approved by the New Albany Municipal Engineer. No building shall be constructed in any area over which easements are hereby reserved.

Easements are hereby reserved in, over and under areas designated hereon as "Private Utility (PU) Easement" for the construction, operation and maintenance of storm water runoff drainage facilities and main line waterline facilities. Such facilities shall be owned and maintained by the Master Association. Said facilities will not be dedicated to the Village of New Albany, Ohio and the Village Of New Albany, Ohio will not be responsible for the maintenance of said facilities.

October > . 2005.

STATE OF OHIO COUNTY OF FRANKLIN

Before me, a Notary Public in and for said State, personally appeared BRENT B. BRADBURY, Chief Financial Officer of THE NEW ALBANY COMPANY LLC, who acknowledged the signing of the foregoing instrument to be his free and voluntary act and deed and the free and voluntary act and deed of said THE NEW ALBANY **COMPANY LLC** for the uses and purposes expressed therein.

In Witness Thereof, I have hereunto set my hand and affixed my official seal this ______ day of _______, 2005.



In Witness Whereof, VINCE KOLLAR, President of DUFFY HOMES, INC., Managing Partner of RICHMOND SQUARE LLC has hereunto set his hand this 20th day of October, 2005.

Signed and acknowledged in the presence of:

STATE OF OHIO COUNTY OF FRANKLIN ss:

Before me, a Notary Public in and for said State, personally appeared VINCE KOLLAR, President of DUFFY HOMES, INC., Managing Partner of RICHMOND **SQUARE LLC**, who acknowledged the signing of the foregoing instrument to be his free and voluntary act and deed and the free and voluntary act and deed of said **RICHMOND SQUARE LLC** for the uses and purposes expressed therein.

In Witness Thereof, I have hereunto set my hand and affixed my official seal this 20 day of October , 2005.

My commission exp



In Witness Whereof, BRENT B. BRADBURY, Chief Financial Officer of THE NEW ALBANY COMPANY LLC, has hereunto set his hand this day of

ned and acknowledged in the presence of:

THE NEW ALBANY COMPANY LLC

expires 9-20-200 LISA J. DINGER NOTARY PUBLIC, STATE OF OHIO MY COMMISSION EXPIRES SEPTEMBER 25, 2006

RICHMOND SQUARE LLC DUFFY HOMES, INC. By: Managing Partner

Vme Nollan VINCE KOLLAR,

(pires May 18, 2008	Notary Public,	Lingler, Not State of	on Pul	عبه
		A		
KIM MILLINGTON tary Public, State of Ohio mmission Expires 05-18-08	4 Y.		er	•
		、		

Approved this 27 day of Feb 2005 2006

Many Ferguson Tayor, New Albany, Ohio

Approved this **24** day of **FEB** 2005 2006

Approved this <u>28</u> day of <u>FEB</u>, 2005 **2006**

Approved this <u>27</u> day of <u>/EB</u> 2008 2006

Approved this 27 day of FEB 2005 **2006**

Council Representative to Planning Commission. New Albany. Ohio

New Albany, Ohio

2006 Approved and accepted by Resolution No. R-42-2005, passed 2005, wherein all of McDonald Lane and Richmond Square shown dedicated hereon are accepted , as such, by the Council for the Village of New Albany, Ohio. Approval of this plat shall become null and void unless recorded prior to

June 21 , 2006. Feb. 21 , 2007. Transferred this // day of // Auch. 2005

Filed for record this <u>17</u>+h day of March 2005 at 9:58A M. Fee \$ 172.80 2006

File No. 200603170050194

Recorded this 17thday of MARCH

Plat Book 109, Pages 5\$6

Franklin County, Ohio

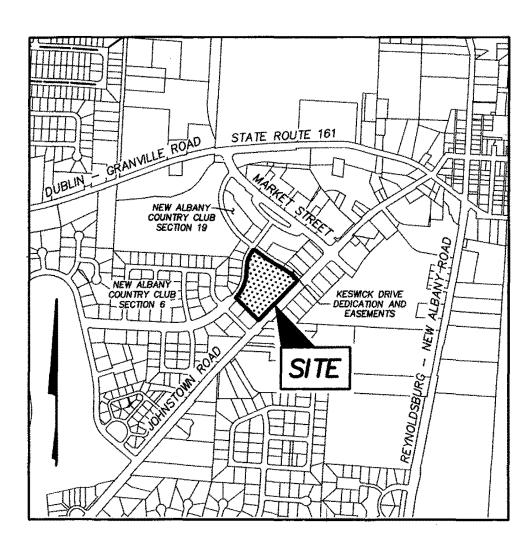
MAR 17 2006 JOSEPHW. TESTA AUDITOR FRANKLIN COUNTY, OHIO

TRANSFERRED



Peputy Auditor, Franklin County,

Robert S. Montgomery/mc Franklin Coudty, Ohio



200603170050194 5172 80 T20060020082

LOCATION MAP AND BACKGROUND DRAWING SCALE: 1'' = 1000'

SURVEY DATA:

BASIS OF BEARINGS: The bearings shown hereon are based on the same meridian as the bearings shown on the subdivision plat entitled "New Albany Country Club Section 19" of record in Plat Book 101, Pages 21 and 22, Recorders Office, Franklin County Ohio. On said plat of record a portion of the centerline of Ogden Woods Boulevard has a bearing of North 04°19'12" East.

SOURCE OF DATA: The sources of recorded survey data are the records of the Franklin County, Ohio, Recorder, referenced in the plan and text of this plat.

IRON PINS, where indicated hereon, unless otherwise. noted, and are iron pipes, thirteen-sixteenths inch inside diameter, thirty inches long with a plastic plug placed in the top end bearing the initials EMHT INC.

PERMANENT MARKERS: Permanent markers, where indicated hereon, are to be one-inch diameter, thirty-inch long, solid iron pins, are to be set to monument the points indicated and are to be set with the top end flush with the surface of the ground and then capped with an aluminum cap stamped EMHT INC. Once installed, the top of the cap shall be marked (punched) to record the actual location of the point. These markers shall be set following the completion of the construction/installation of the street pavement and utilities and prior to the Village of New Albany, Ohio's acceptance of these subdivision improvements. The New Albany, Ohio, Municipal Engineer shall be notified when the markers are in place.

SURVEYED & PLATTED



5500 New Albany Road, Columbus, OH 43054 Phone: 614.775.4500 Fax: 614.775.4800 Phone: 614.775.4500 M C M X X V I

We do hereby certify that we have surveyed the above premises, prepared the attached plat, and that said plat is correct. All dimensions are in feet and decimal parts thereof.

o = Iron Pin (See Survey Data) • = MAG Nail to be set

🕲 = Permanent Marker (See Survey Data)

Professional Surveyor No. 7211

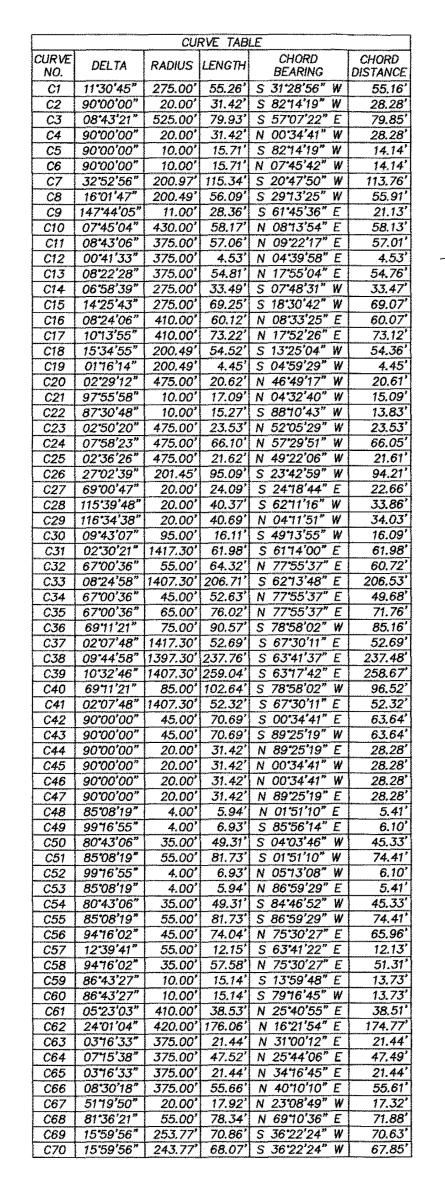


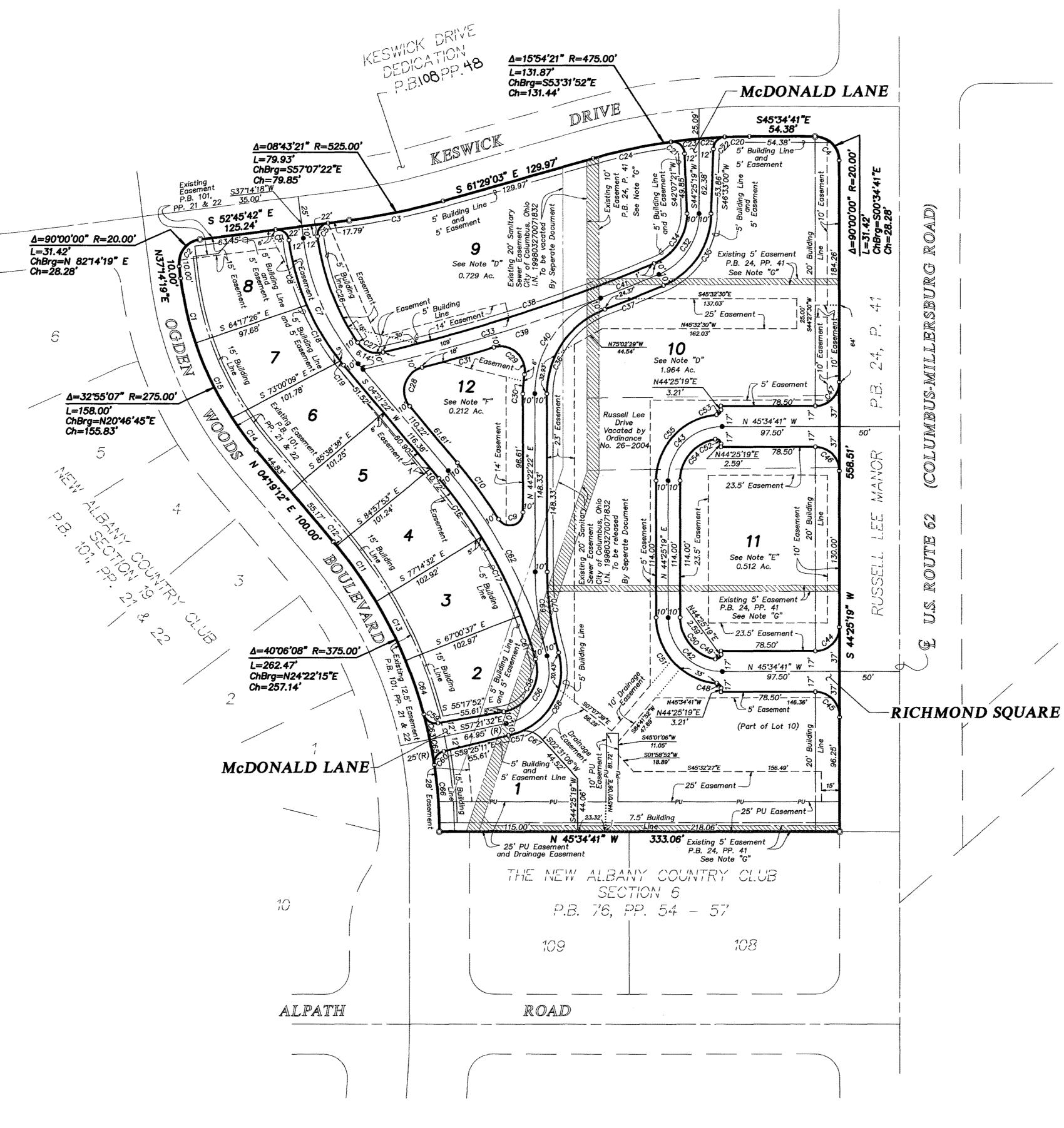
10	-18.0
	Date

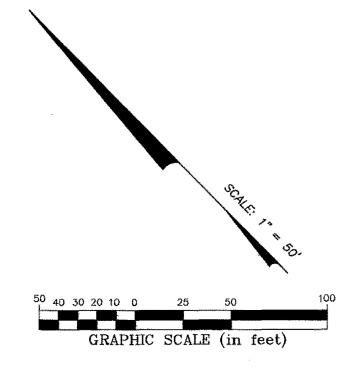
NEW ALBANY COUNTRY CLUB SECTION 21 RICHMOND SQUARE ...

20050262

NEW ALBANY COUNTRY CLUB SECTION 21 **RICHMOND SQUARE**







NOTE "A" - No determination has been made by the Village of New Albany. Ohio as to whether the area proposed to be platted contains area(s) that could be classified as Wetlands by the Army Corps of Engineers. In is the developer's responsibility to determine whether Wetlands exist on the area hereby platted. The Village of New Albany, Ohio, approval of this final plat of New Albany Country Club Section 21 Richmond Square does not imply any approval of the site as it may pertain to Wetlands.

NOTE "B" - All of the area hereby platted is within Zone X (area determined to be outside 500-year floodplain) as shown on Federal Emergency Management Agency Flood Insurance Rate Map for Franklin, County, Ohio and Incorporated Areas, map numbered 39049C0180 G with effective date of August 2, 1995.

NOTE "C" - DEPRESSED DRIVEWAYS: Depressed driveways are hereby prohibited on all lots in the New Albany Country Club Section 21 Richmond Square subdivision. Nothing herein, however, shall prohibit the construction and use of, if otherwise permitted, a driveway alongside or to the rear of a residential structure.

NOTE "D" - LOTS 9 AND 10: Lots 9 and 10, as numbered and delineated hereon, shall be owned and maintained by The Developer, their successors, and/or assigns.

NOTE "E" - LOT 11: Lot 11, as numbered and delineated hereon, shall be owned by the Village of New Albany, Ohio, and maintained by an association comprised of the owners of the fee simple titles to the lots in the New Albany Country Club subdivisions. Said association shall maintain said lot areas for a period ending twenty (20) years after the date of recordation of this plat of New Albany Country Club Section 21 Richmond Square in the plat records of the Franklin County, Ohio Recorder and shall, during said maintenance period, maintain said lot areas at its cost and at its risk and shall hold the Village of New Albany, Ohio harmless for actions resulting from said maintenance.

NOTE "F" - LOT 12: Lot 12, as numbered and delineated hereon, shall be owned and maintained by an association comprised of the owners of the fee simple titles to the lots in the New Albany Country Club subdivisions.

NOTE: "G" - RELEASE OF CERTAIN EASEMENTS: The area of land indicated hereon by hatching and dedicated to the Village of New Albany, Ohio as part of the subdivision entitled "Russell Lee Manor" is of record in Plat Book 24, Page 41, Recorders Office, Franklin County, Ohio. The easements held by the Village of New Albany, Ohio, by virtue of said plat, within said areas shown by hatching, are hereby released.

NOTE "H": At the time of platting, electric, cable, and telephone service providers have not issued information required so that easement areas, in addition to those shown on this plat as deemed necessary by these providers for the installation and maintenance of all of their main line facilities, could conveniently be shown on this plat. Existing recorded easement information about New Albany Country Club Section 21 Richmond Square or any part thereof can be acquired by a competent examination of the then current public records, including those in the Recorder's Office, Franklin County, Ohio.

